ADAMERA MINERALS CORP

FOCUSED ON DISCOVERY



Q2 2023

Forward Looking Statement

Information in this presentation may be forward looking. Forward looking information is subject to known and unknow risks, uncertainties and other factors, including potentially inaccurate assumptions, which may cause the actual result performance or achievements to be materially different from the future results, performance or achievements expected or implied by the forward looking information which speaks only as of the date of this presentation. No invitation to purchase securities is being made. Project QP's are listed in the news release on the company's website. For more detailed information about the Company, please see our Annual Information form, Financial Statements, and other materials available from <u>www.sedar.com</u>



ADAMERA MINERALS

BUCKHORN 2.0 GOLD PROJECT NEW GOLD ZONE AT VTEM 1 700 METRES FROM BUCKHORN MINE

LAMEFOOT SOUTH GOLD PROJECT RECENTLY DISCOVERED HIGH-GRADE GOLD

SOUTH HEDLEY PROJECT - CANADA NEW TARGETS DEVELOPING



TARGETING HIGH-GRADE GOLD

PROPERTIES NEAR PAST PRODUCERS

LOWER RISK BROWNFIELD EXPLORATION

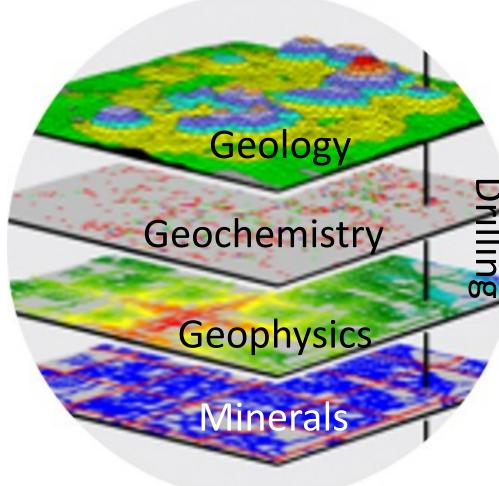


EXPLORING IN THE SHADOW OF A HEADFRAME

TARGETING HIGH-GRADE GOLD

HIGH RESOLUTION SURVEYS TO FIND UNEXPOSED MINERALIZATION

NEW METHODS TO FIND WHAT WAS MISSED

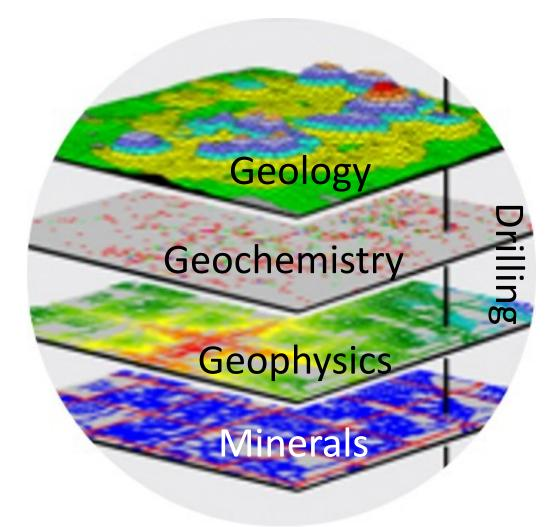


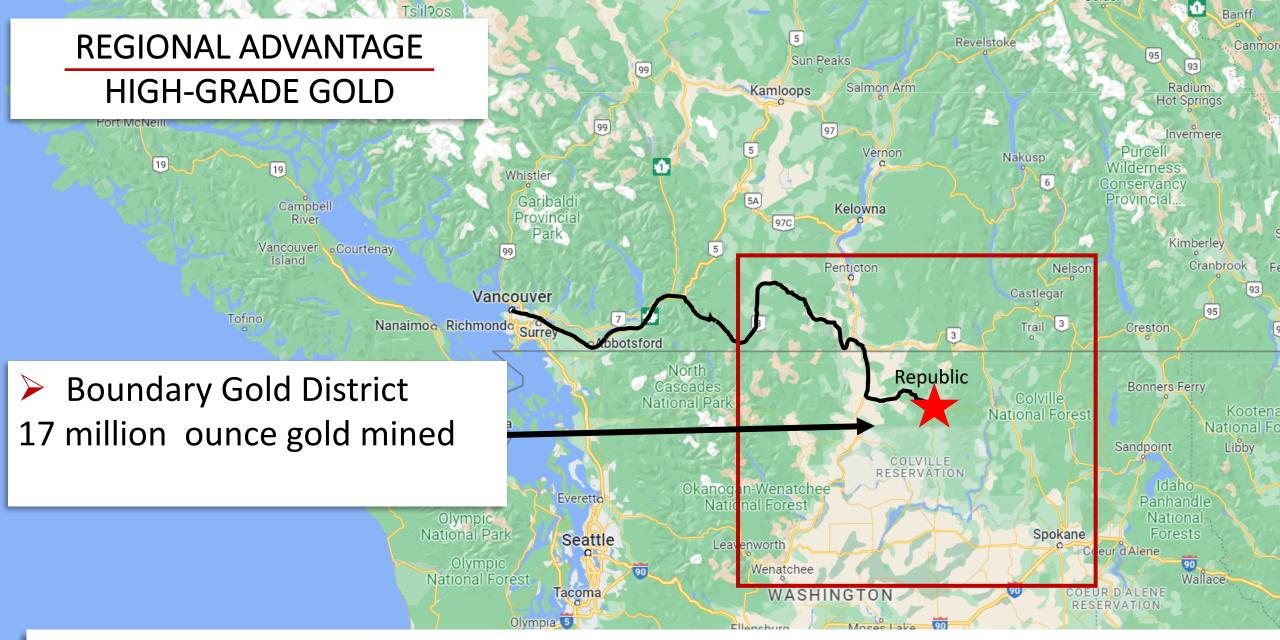
RESULTS FOR 2022 HIGH-GRADE GOLD

► NEW DISCOVERY AT LAMEFOOT SOUTH

► NEW HIGH-GRADE AT BUCKHORN 2.0

► NEW TARGETS AT SOUTH HEDLEY, BC



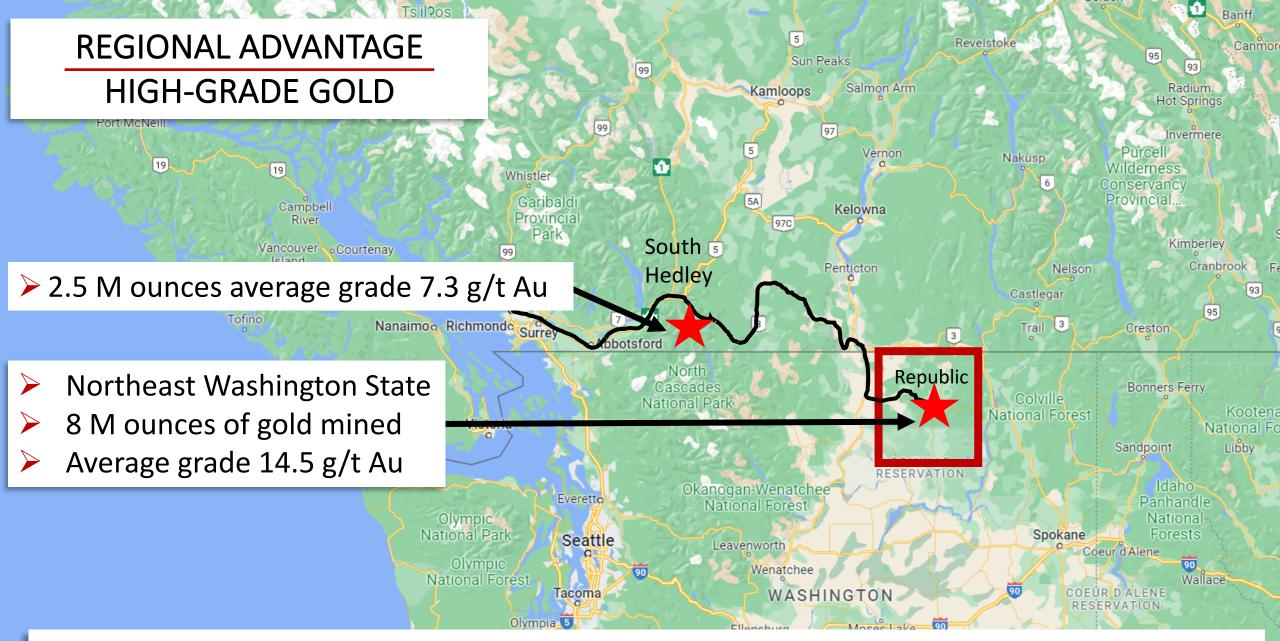


"KNOWN MINING DISTRICT - NEARBY LOCATION - WELL DEVELOPED INFRASTRUCTURE"

0

Lewiston

Google



"BEST PLACE TO LOOK FOR HIGH-GRADE GOLD IS IN A DISTRICT WITH HIGH GRADE GOLD"

Google

Lewiston

WASHINGTON **PROPERTIES**

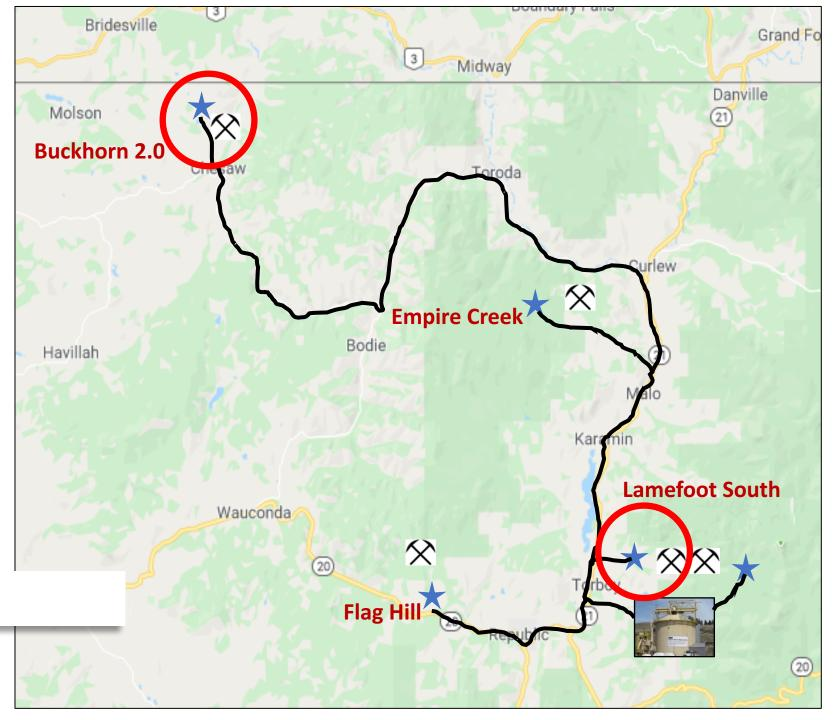
PROXIMAL TO MINES





>2000 TON/DAY MILL

DISTANCE FROM MILL 5 TO 80 KM



"ALL ROADS LEAD TO A MILL"

BUCKHORN 2.0

► NEW HIGH-GRADE ZONE DISCOVERED

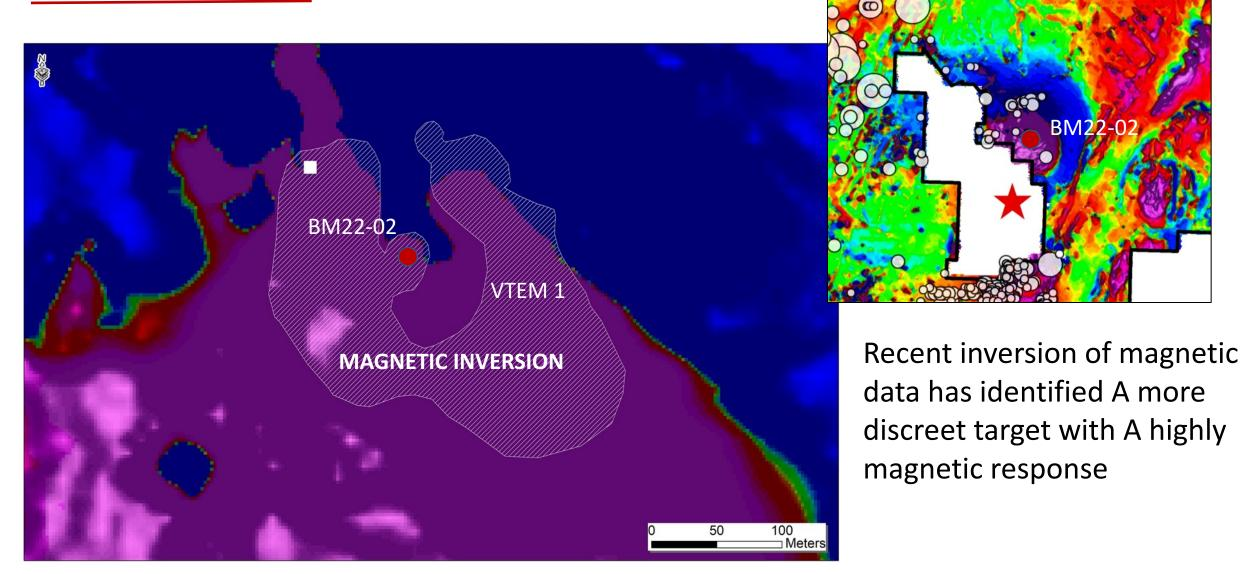
▶ 700 METRES FROM BUCKHORN MINE

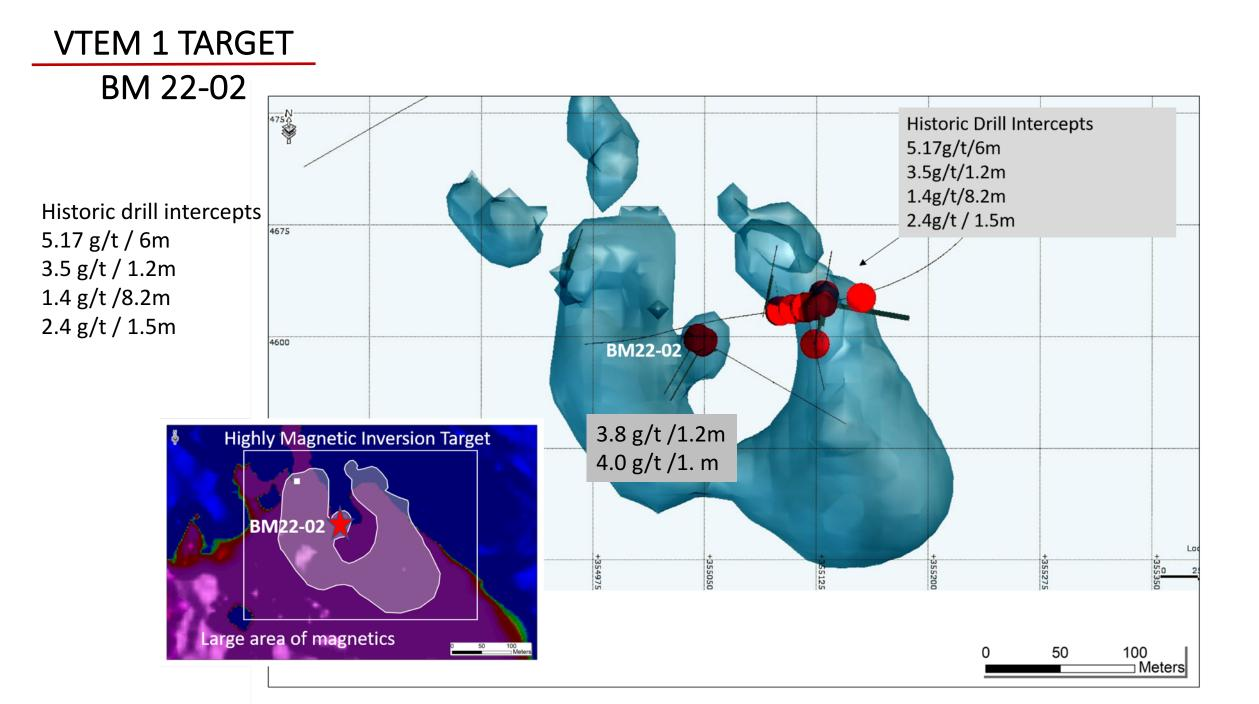
► REQUIRES FOLLOW UP DRILLING





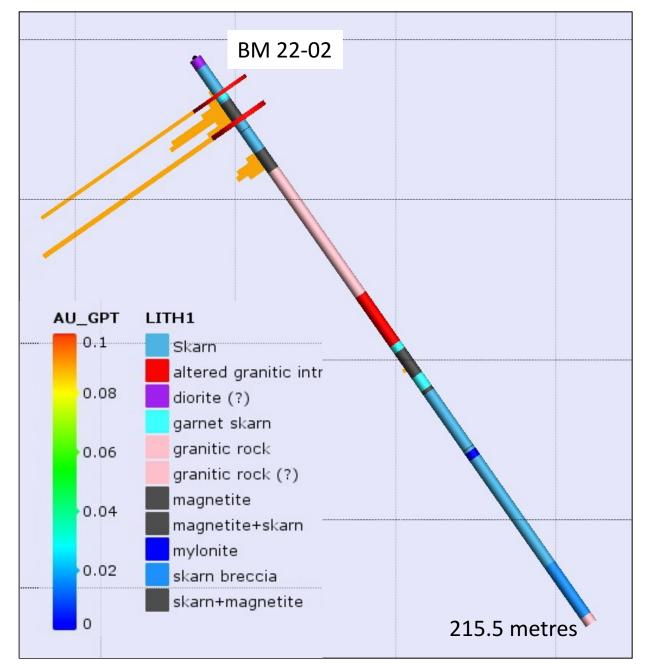
VTEM 1 New Zone



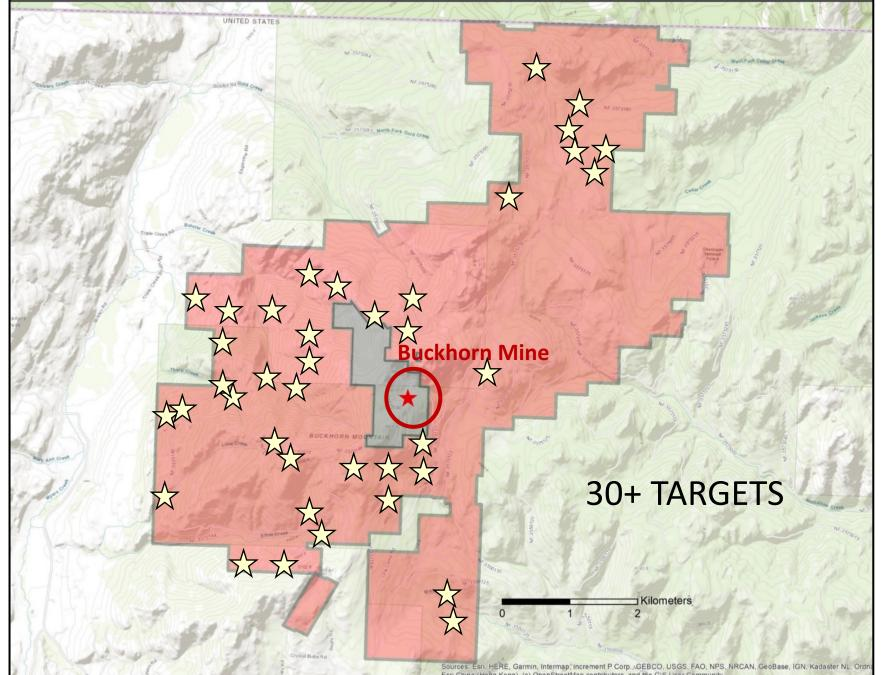


RESULTS FOR BM 22-02 HIGH-GRADE GOLD

Zone	From (m)	To (m)	Interval (m)	Gold (g/t)
Upper	12.8	14	1.2	3.8
Magnetite	14	22.8	8.8	0.2
Lower	22.8	24.4	1.6	4.0



2023 BUCKHORN 2.0 NUMEROUS TARGETS TO DRILL



LAMEFOOT SOUTH

NEW DISCOVERY

4.5 m of 10.5 g/t gold

FOLLOW UP DRILLING COMPLETE ASSAYS PENDING





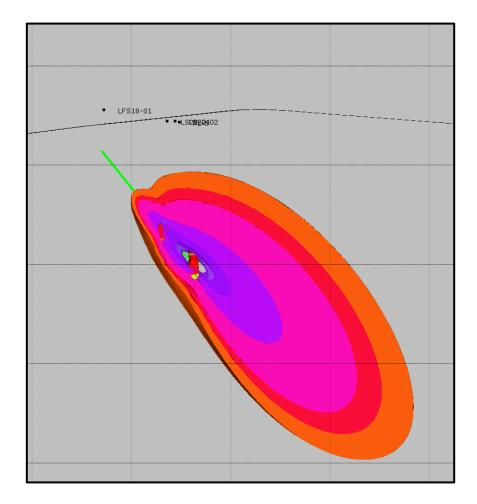
MINERALIZATION LAMEFOOT SOUTH

From (m)	To ^(m)	Interval	Au (g/t)	
29.57	33.99	4.4	10.51	
29.57	30.94	1.37	4.54	
31.70	32.92	1.22	14.31	2.30m @
32.92	33.99	1.07	21.24	17.5 g/t Au



MODELED ZONE LAMEFOOT SOUTH

Modelled Target



Modelled X-section

LAMEFOOT SOUTH PROXIMAL TO MINE

NEW DISCOVERY 4.5m @10.5 g/t Au

500 M FROM LAMEFOOT MINE ~1M oz at 8-10 g/t gold

5 FOLLOW-UP HOLES COMPLETE

ASSAYS PENDING

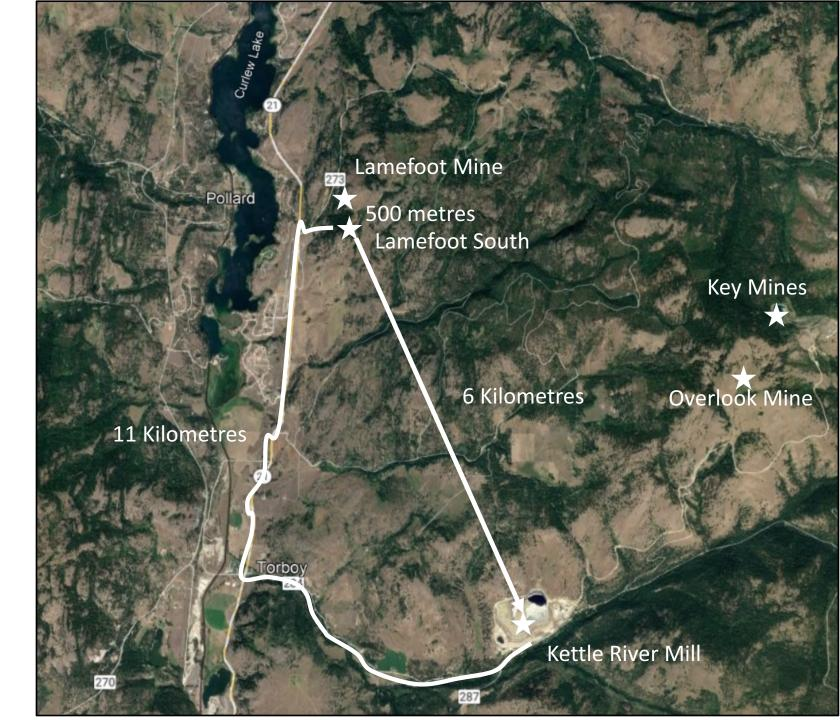


INFRASTRUCTURE LAMEFOOT SOUTH

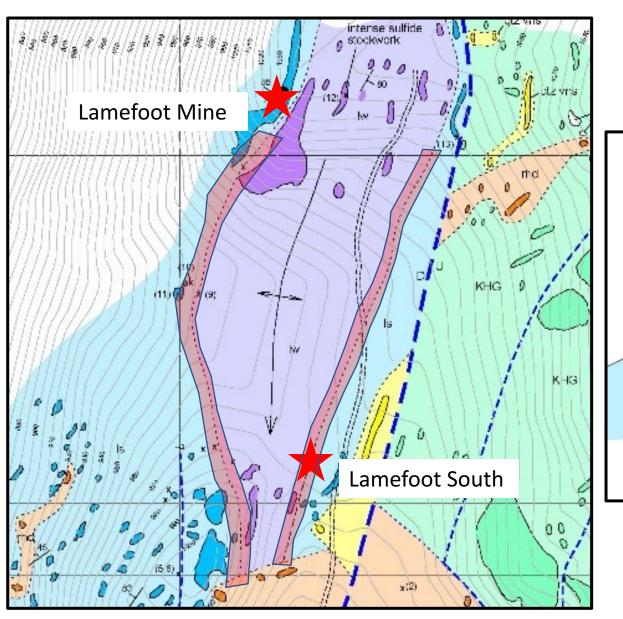
ALONG HIGHWAY 21

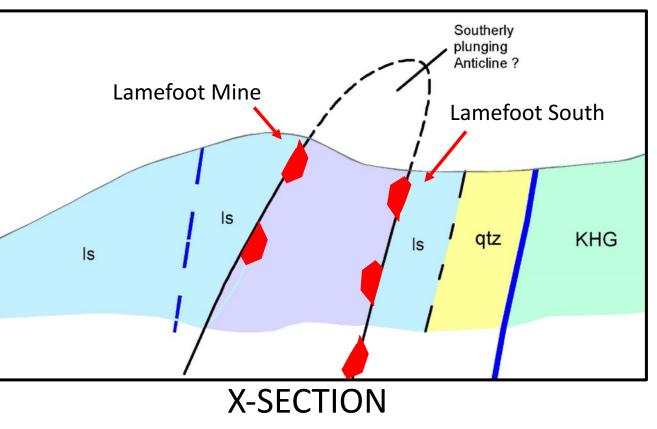
6 KM FROM KETTLE RIVER MILL

11 KM BY EXISTING ROADS

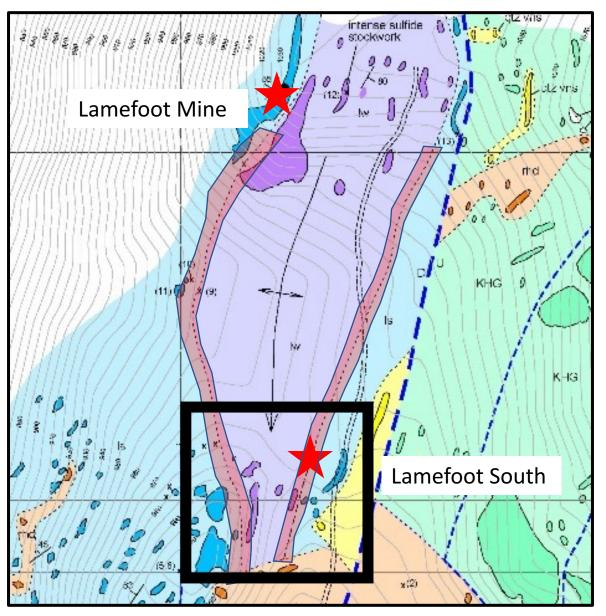


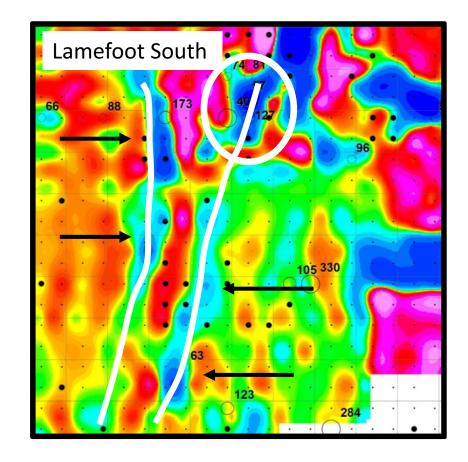
GEOLOGICAL ADVANTAGE LAMEFOOT SOUTH





GEOLOGICAL ADVANTAGE LAMEFOOT SOUTH

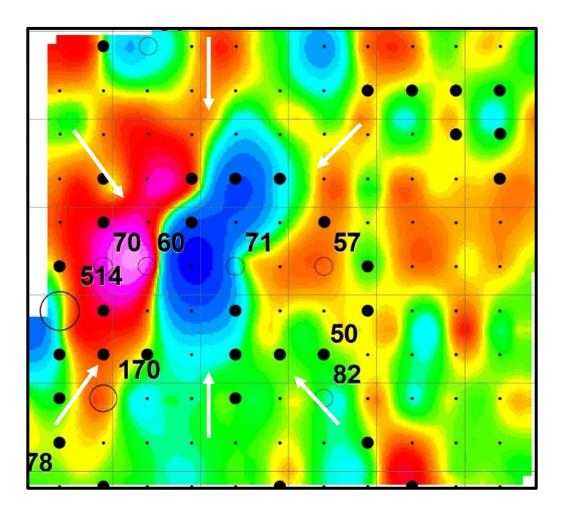




LAMEFOOT SOUTH NUMEROUS TARGETS SIZE POTENTIAL

- NEW DISCOVERY OF HIGH-GRADE GOLD
- DETERMINE ORIENTATION OF MINERALIZATION
- WELL DEFINED TARGET SPECS

 SP, SULFIDES, TRACE ELEMENTS
- NUMEROUS SIMILAR NEARBY TARGETS TO TEST

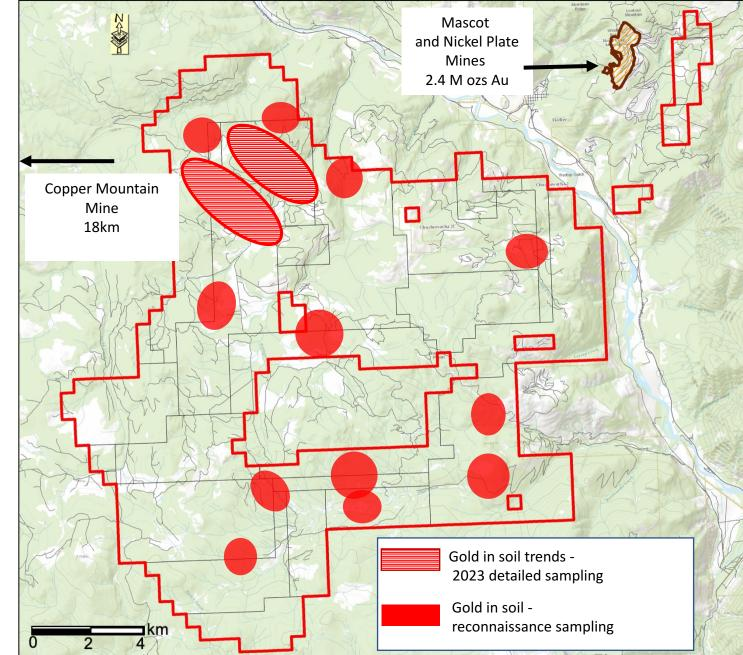


SOUTH HEDLEY PROJECT HEDLEY, BC CANADA

PROJECT GENERATION – COPPER - GOLD

- 5 KM SOUTH OF THE MASCOT AND NICKEL PLATE GOLD MINES AND 18 KM EAST OF COPPER MOUNTAIN MINE
- MORE THAN 21,000 HECTARES
- ASSAYS FOR COPPER AND
 OTHER ELEMENTS PENDING
- NUMEROUS ANOMALIES FOR
 FOLLOW UP

VARIOUS OPTIONS WILL BE CONSIDERED FOR THE TARGET AREAS INCLUDING RETENTION OF 100% INTEREST BY ADAMERA, JOINT VENTURE OR CASH SALE.



ADAMERA HIGHLIGHTS 2023

- HIGH- GRADE GOLD DRILL RESULTS ON TWO PROJECTS
- FOLLOW-UP DRILLING LAMEFOOT SOUTH
- ► FOLLOW-UP DRILLING BUCKHORN 2.0
- NEW TARGETS FOR FOLLOW UP ON HEDLEY PROJECT IN BC



THE MANAGEMENT AND ADVISORS TEAM HAS SUCCESSFULLY TAKEN COMPANIES FROM PROJECT GENERATION TO PRODUCTION AND /OR ACQUISITION.

MANAGEMENT

Chairman of the Board Yale Simpson

President and CEO Mark Kolebaba

Chief Financial Officer Mark T. Brown

DIRECTORS

Mark Jones Christopher Herald Bernard Kahlert Alejandro Adams

ADVISORS

Peter Cooper Graeme Currie Cecil Bond

TSX-V	ADZ
Price	\$0.05
Shares Outstanding	222,772,928
Warrants	32,011,332
Options	15,040,000
Fully Diluted	269,824,260

Share Structure – March 2023

HEAD OFFICE ADAMERA MINERALS CORP. 11TH FLOOR - 1111 MELVILLE ST. VANCOUVER, BC CANADA, V6E 3V6



Thank You

TSX-V: ADZ

OTC: DDNFF

LINKEDIN : @ADAMERAMINERALS

TWITTER: ADZ_ADAMERA

FACEBOOK: Adamera Minerals

EMAIL: INFO@ADAMERA.COM PHONE: +1.604.689.2010 FAX: +1.604.484.7143

Forward Looking Statement

Information in this presentation may be forward looking. Forward looking information is subject to known and unknown risks, uncertainties and other factors, including potentially inaccurate assumptions, which may cause the actual results, performance or achievements to be materially different from the future results, performance or achievements expected or implied by the forward looking information which speaks only as of the date of this presentation. No invitation to purchase securities is being made. Project QP's are listed in the news release on the company's website. For more detailed information about the Company, please see our Annual Information form, Financial Statements, and other materials available from www.sedar.com.